								PART 1 O	F 2											
TAX COULES		UT	C Tax F OTHER	OMBINE Rates Su TAXES Rates	D SALE bject to APPLY s In effec	S AND US Streamlin	SE TAX R ne Sales T AIN TRAN uly 1, 2028	ax Rules ISACTIONS 5	ст	LS = LocCO = CoMT = M:MA = AcMF = M:CT = CoHT = Hi;HH = CoAT = TrCP = Co	te Sales & U cal Sales & I unty Option ass Transit Id'I Mass Tr ass tran Fix unty Option ghways Tax ghways Tax unty Airpo ansportatio unty Public pplemental	Use Tax n Sales Tax Tax ransit Tax ed Guidewa n Transport rt, Highway on Infrastru Transit	ation , Public Tr cture		CF = Corre CR = Capit (a) Taxing o (b) Snyderv Summit Co generally Z	nical, Cultu o Option T or Town O rt Communi- cal City Re entity is no ville Basin unty, uses IP Code 8- tment Zon and have	rral, Zoo Ta ax ption Tax nity Tax (In cility Tax vitalization t an incorp Transit Dis Transit Dis Park City a 4098. es are locat the same ta	ncludes Add'l R Tax orated city or t trict is located as the mailing c red within the r	own in unincorp ity and is	
	Cnty/																			
	City	Cor	Common Rates Transit and Highways					ghways				Hosp	Arts & Zoo	City/Tow	vn Opt.	Imp	pacted Comm	. C	Combined	
Location	Code	ST*	LS	CO	MT	MA	MF	СТ НТ	HH	AT	CP	SM	RH	CZ	TO	TN	RR	CF	CR s	Sales Rate

INSTRUCTIONS:

The combined sales rate for the various localities in this section applies to all taxable sales in the state. Other taxes and fees, such as transient room, short-term vehicle leasing, restaurant, telecommunications and municipal energy are in addition to the combined rate. Please see the following section for these rates. Refer to Publication 25 for more information on the taxability of certain transactions.

These rate charts should not be used for sourcing sales from out-of-state sellers to locations in Utah. Out-of-state sellers should source their sales based on the ZIP +4 of the customer's address. For more information, see https://tax.utah.gov/sales/non-nexus

* The tax on food and food ingredients is 3.0% statewide. This includes the state rate of 1.75%, local option rate of 1.0% and county option rate of 0.25%.

For sales of residential energy, the combined rate is reduced by 2.85%.

THE TAX COOPERSION		UT,	Tax F OTHER	OMBINE Rates Su TAXES Rate	ED SALE Ibject to APPLY 1 s In effec	S AND L Streamli TO CER ct as of J	2 - SALES JSE TAX ine Sales FAIN TRA July 1, 20 tions I	RATES Tax Rul ANSACT	es	Т	LS = Loc $CO = Co$ $MT = Ma$ $MA = Ad$ $MF = Ma$ $CT = Co$ $HT = Hig$ $HH = Co$ $AT = Tr$ $CP = Con$	ass Transit Id'l Mass T ass tran Fix unty Optio ghways Tay ounty Airpo ansportatio unty Public	Use Tax n Sales Tax Tax ransit Tax ed Guidewa n Transport s ort, Highway on Infrastru	ay tation y, Public Tr cture	ansit	CZ = Bota TO = Tow TN = City RR = Reso CF = Corr CR = Cap (a) Taxing (b) Snyder Summit C generally (c) Reinver boundarie	yn Option T or Town C ort Commu rectional Fa ital City Re g entity is ne rville Basin County, uses ZIP Code 8 estment Zon	ural, Zoo T. `ax Dption Tax nity Tax (In acility Tax evitalization ot an incorp Transit Dis 5 Park City 4098. mes are locat the same ta	ncludes Add Tax oorated city strict is loc: as the mail ted within t	or town ated in unin ing city and	
	Cnty/				1																
Leastion	City	Con ST*	nmon Rate LS	s CO	мт	MA	MF	Trans CT	it and Hig	-		СР	SM	Hosp	Arts & Zoo CZ	City/To TO	wn Opt.	Im RR	pacted Co CF		Combined
Location	Code	۶I.	LS	ιu	IVI I	MA	MF	ι	HT	HH	AT	C۲	214	RH	ιz	10	TN	RR	LF	CR	Sales Rate
Beaver County	01-000	4.85% *	1.00%	0.25%							0.25%										6.35%
Beaver City	01-002	4.85% *	1.00%	0.25%							0.25%			1.00%							7.35%
Milford	01-008	4.85% *	1.00%	0.25%							0.25%										6.35%
Minersville	01-009	4.85% *	1.00%	0.25%							0.25%										6.35%
UIPA Min Mt - Beaver Co	(a) 01-500	4.85% *	1.00%	0.25%	ļ		ļ			L	0.25%						L		L	ļ	6.35%
UIPA Min Mt - Beaver City	(a) 01-501	4.85% *	1.00%	0.25%							0.25%			1.00%							7.35%
UIPA Min Mt - Milford	(a) 01-502	4.85% *	1.00%	0.25%						I	0.25%				L		L	1	I	1	6.35%
Box Elder County	02-000	4.85% *	1.00%	0.25%			0.30%				0.25%										6.65%
Bear River	02-004	4.85% *	1.00%	0.25%			0.30%				0.25%										6.65%
Brigham	02-017	4.85% *	1.00%	0.25%	0.30%		0.30%				0.25%										6.95%
Corinne	02-025	4.85% *	1.00%	0.25%			0.30%				0.25%										6.65%
Deweyville	02-032	4.85% *	1.00%	0.25%			0.30%				0.25%										6.65%
Elwood	02-035	4.85% *	1.00%	0.25%			0.30%				0.25%										6.65%
Fielding	02-041	4.85% *	1.00%	0.25%			0.30%				0.25%										6.65%
Garland	02-044	4.85% *	1.00%	0.25%			0.30%				0.25%										6.65%
Honeyville	02-054	4.85% *	1.00%	0.25%			0.30%				0.25%										6.65%
Howell	02-057	4.85% *	1.00%	0.25%			0.30%				0.25%										6.65%
Mantua	02-069	4.85% *	1.00%	0.25%			0.30%		0.30%		0.25%										6.95%
Perry	02-086	4.85% *	1.00%	0.25%			0.30%		0.30%		0.25%										6.95%
Plymouth	02-090	4.85% *	1.00%	0.25%			0.30%				0.25%										6.65%
Portage	02-092	4.85% *	1.00%	0.25%			0.30%				0.25%										6.65%
Snowville	02-100	4.85% *	1.00%	0.25%			0.30%				0.25%					1.00%					7.65%
Tremonton	02-113	4.85% *	1.00%	0.25%			0.30%				0.25%										6.65%
Willard	02-120	4.85% *	1.00%	0.25%			0.30%		0.30%		0.25%										6.95%
MIDA NG - Brigham City	(a) 02-301	4.85% *	1.00%	0.25%	0.30%		0.30%			L	0.25%	ļ					ļ		L	ļ	6.95%
UIPA GS - Box Elder Co	(a) 02-500	4.85% *	1.00%	0.25%			0.30%				0.25%										6.65%
UIPA GS - Brigham City	(a) 02-501	4.85% *	1.00%	0.25%	0.30%		0.30%				0.25%										6.95%
UIPA GS - Garland	(a) 02-502	4.85% *	1.00%	0.25%			0.30%				0.25%										6.65%
UIPA GS - Tremonton	(a) 02-503	4.85% *	1.00%	0.25%	L		0.30%			L	0.25%		1		L		L	1	L	1	6.65%
Cache County	03-000	4.85% *	1.00%	0.25%			0.30%	0.25%			0.25%				0.10%						7.00%
Amalga	03-001	4.85% *	1.00%	0.25%			0.30%	0.25%			0.25%				0.10%						7.00%
Clarkston	03-014	4.85% *	1.00%	0.25%			0.30%	0.25%			0.25%				0.10%						7.00%
Cornish	03-017	4.85% *	1.00%	0.25%			0.30%	0.25%			0.25%				0.10%						7.00%
Hyde Park	03-032	4.85% *	1.00%	0.25%	0.25%		0.30%	0.25%			0.25%				0.10%						7.25%
Hyrum	03-033	4.85% *	1.00%	0.25%	0.30%		0.30%	0.25%			0.25%				0.10%						7.30%
Lewiston	03-036	4.85% *	1.00%	0.25%	0.25%		0.30%	0.25%			0.25%				0.10%						7.25%
Logan	03-038	4.85% *	1.00%	0.25%	0.30%		0.30%	0.25%			0.25%				0.10%						7.30%
Mendon	03-041	4.85% *	1.00%	0.25%			0.30%	0.25%			0.25%				0.10%						7.00%
Millville	03-044	4.85% *	1.00%	0.25%	0.25%		0.30%	0.25%			0.25%				0.10%						7.25%
Newton	03-047	4.85% *	1.00%	0.25%			0.30%	0.25%			0.25%				0.10%						7.00%



UTAH CODE TITLE 59, CHAPTER 12 - SALES & USE TAX ACT COMBINED SALES AND USE TAX RATES Tax Rates Subject to Streamline Sales Tax Rules OTHER TAXES APPLY TO CERTAIN TRANSACTIONS

Rates In effect as of July 1, 2025

Please see instructions below

ST = State Sales & Use Tax LS = Local Sales & Use Tax

MF = Mass tran Fixed Guideway CT = County Option Transportation

AT = Transportation Infrastructure

SM = Supplemental State Sales & Use

CP = County Public Transit

MT = Mass Transit Tax MA = Add'l Mass Transit Tax

HT = Highways Tax

CO = County Option Sales Tax

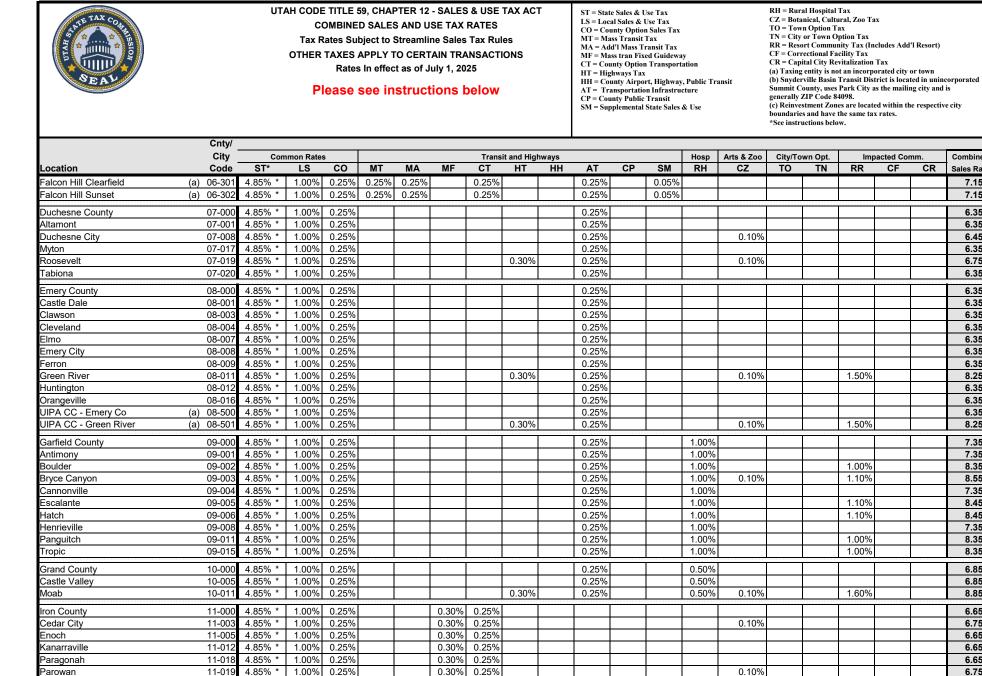
HH = County Airport, Highway, Public Transit

- TO = Town Option Tax
- CZ = Botanical, Cultural, Zoo Tax

RH = Rural Hospital Tax

- TN = City or Town Option Tax RR = Resort Community Tax (Includes Add'l Resort)
- CF = Correctional Facility Tax CR = Capital City Revitalization Tax
- (a) Taxing entity is not an incorporated city or town (b) Snyderville Basin Transit District is located in unincorporated
- Summit County, uses Park City as the mailing city and is
- generally ZIP Code 84098. (c) Reinvestment Zones are located within the respective city
 - boundaries and have the same tax rates. *See instructions below.

																		••			
	Cnty/													-				1			
	City		mon Rates						it and High	-				Hosp	Arts & Zoo		wn Opt.		pacted Co		Combined
Location	Code	ST*		CO	MT	MA	MF	СТ	HT	HH	AT	CP	SM	RH	CZ	то	TN	RR	CF	CR	Sales Rate
North Logan	03-049	4.85% *		0.25%	0.30%		0.30%	0.25%			0.25%				0.10%						7.30%
Paradise	03-053	4.85% *		0.25%	0.000/		0.30%	0.25%			0.25%				0.10%						7.00%
Providence	03-056	4.85% *		0.25%	0.30%		0.30%	0.25%			0.25%				0.10%						7.30%
Richmond	03-059	4.85% *		0.25%	0.30%		0.30%	0.25%			0.25%				0.10%						7.30%
River Heights	03-060	4.85% *		0.25%	0.30%		0.30%	0.25%			0.25%				0.10%						7.30%
Smithfield	03-062	4.85% *		0.25%	0.30%		0.30%	0.25%			0.25%				0.10%						7.30%
Wellsville	03-076	4.85% *		0.25%			0.30%	0.25%			0.25%				0.10%						7.00%
Trenton	03-081	4.85% *		0.25%	/		0.30%	0.25%			0.25%				0.10%						7.00%
Nibley	03-098	4.85% *		0.25%	0.30%		0.30%	0.25%			0.25%				0.10%						7.30%
MIDA NG - Logan	(a) 03-301	4.85% *		0.25%	0.30%		0.30%	0.25%			0.25%				0.10%						7.30%
Cache Valley Transit	(a) 03-900	4.85% *	1.00% 0	0.25%	0.25%		0.30%	0.25%			0.25%				0.10%					<u> </u>	7.25%
Carbon County	04-000	4.85% *	1.00% 0).25%							0.25%										6.35%
Helper	04-016	4.85% *	1.00% 0	0.25%							0.25%				0.10%						6.45%
Price	04-035	4.85% *	1.00% 0	0.25%					0.30%		0.25%				0.10%						6.75%
Scofield	04-040	4.85% *	1.00% 0).25%							0.25%										6.35%
Wellington	04-053	4.85% *	1.00% 0	0.25%					0.30%		0.25%										6.65%
East Carbon	04-058	4.85% *	1.00% 0	0.25%							0.25%										6.35%
MIDA NG - Carbon Co	(a) 04-300	4.85% *	1.00% 0	0.25%							0.25%										6.35%
UIPA CC - Carbon Co	(a) 04-500	4.85% *	1.00% 0	0.25%							0.25%										6.35%
UIPA CC - Wellington	(a) 04-501	4.85% *	1.00% 0).25%					0.30%		0.25%										6.65%
Daggett County	05-000	4.85% *	1.00% 0	0.25%			0.30%				0.25%			1.00%							7.65%
Dutch John	05-002	4.85% *	1.00% 0	0.25%			0.30%				0.25%			1.00%				1.10%			8.75%
Manila	05-006	4.85% *	1.00% 0	0.25%			0.30%				0.25%			1.00%							7.65%
Davis County	06-000	4.85% *		0.25%	0.25%	0.25%		0.25%			0.25%		0.05%								7.15%
Bountiful	06-004	4.85% *).25%	0.25%	0.25%		0.25%			0.25%		0.05%		0.10%						7.25%
Centerville	06-006	4.85% *	1.00% 0).25%	0.25%	0.25%		0.25%			0.25%		0.05%		0.10%						7.25%
Clearfield	06-008	4.85% *).25%	0.25%	0.25%		0.25%			0.25%		0.05%		0.10%						7.25%
Fruit Heights	06-010	4.85% *		0.25%	0.25%	0.25%		0.25%			0.25%		0.05%								7.15%
Farmington	06-017	4.85% *		0.25%	0.25%	0.25%		0.25%			0.25%		0.05%		0.10%						7.25%
Kaysville	06-026	4.85% *).25%	0.25%	0.25%		0.25%			0.25%		0.05%		0.10%						7.25%
Layton	06-030	4.85% *		0.25%	0.25%	0.25%		0.25%			0.25%		0.05%		0.10%						7.25%
North Salt Lake	06-035	4.85% *		0.25%	0.25%	0.25%		0.25%			0.25%		0.05%		0.10%						7.25%
South Weber	06-045	4.85% *).25%	0.25%	0.25%		0.25%			0.25%		0.05%		0.10%						7.25%
Sunset	06-048	4.85% *	1.00% 0).25%	0.25%	0.25%		0.25%			0.25%		0.05%								7.15%
Syracuse	06-049	4.85% *		0.25%	0.25%	0.25%		0.25%			0.25%		0.05%		0.10%						7.25%
West Point	06-056	4.85% *).25%	0.25%	0.25%		0.25%			0.25%		0.05%								7.15%
Woods Cross	06-057	4.85% *).25%	0.25%	0.25%		0.25%			0.25%		0.05%		0.10%						7.25%
Clinton	06-059	4.85% *	1.00% 0).25%	0.25%	0.25%		0.25%			0.25%		0.05%		0.10%						7.25%
West Bountiful	06-061	4.85% *	1.00% 0).25%	0.25%	0.25%		0.25%			0.25%		0.05%		0.10%						7.25%
Falcon Hill Davis	(a) 06-300	4.85% *	1.00% 0).25%	0.25%	0.25%		0.25%			0.25%		0.05%								7.15%



Parowan

Combined

Sales Rate

7.15%

7.15%

6.35%

6.35%

6.45%

6.35%

6.75%

6.35%

6.35%

6.35%

6.35%

6.35%

6.35%

6.35%

6.35%

8.25%

6.35%

6.35%

6.35%

8.25%

7.35%

7.35%

8.35%

8.55%

7.35%

8.45%

8.45%

7.35%

8.35%

8.35%

6.85%

6.85%

8.85%

6.65%

6.75%

6.65%

6.65%

6.65%

6.75%

CF

CR



UTAH CODE TITLE 59, CHAPTER 12 - SALES & USE TAX ACT COMBINED SALES AND USE TAX RATES Tax Rates Subject to Streamline Sales Tax Rules OTHER TAXES APPLY TO CERTAIN TRANSACTIONS

Rates In effect as of July 1, 2025

Please see instructions below

ST = State Sales & Use Tax

- LS = Local Sales & Use Tax CO = County Option Sales Tax
- MT = Mass Transit Tax MA = Add'l Mass Transit Tax
- MF = Mass tran Fixed Guideway
- CT = County Option Transportation
- HT = Highways Tax
- HH = County Airport, Highway, Public Transit
- AT = Transportation Infrastructure
- **CP = County Public Transit**
- SM = Supplemental State Sales & Use

RH = Rural Hospital Tax CZ = Botanical, Cultural, Zoo Tax TO = Town Option Tax TN = City or Town Option Tax RR = Resort Community Tax (Includes Add'l Resort) CF = Correctional Facility Tax CR = Capital City Revitalization Tax (a) Taxing entity is not an incorporated city or town (b) Snyderville Basin Transit District is located in unincorporated Summit County, uses Park City as the mailing city and is generally ZIP Code 84098. (c) Reinvestment Zones are located within the respective city boundaries and have the same tax rates. *See instructions below.

	Cnty/																				
	City		nmon Rate	-					it and High	nways				Hosp	Arts & Zoo	City/Tov			acted Cor		Combine
Location	Code	ST*	LS	CO	MT	MA	MF	СТ	HT	HH	AT	CP	SM	RH	CZ	то	TN	RR	CF	CR	Sales Ra
Brian Head	11-028	4.85% *	1.00%	0.25%			0.30%	0.25%	0.30%						0.10%			1.60%			8.65
MIDA NG - Cedar City	(a) 11-301	4.85% *	1.00%	0.25%			0.30%	0.25%							0.10%						6.75
Inland Port Iron Springs	(a) 11-501	4.85% *	1.00%	0.25%			0.30%	0.25%													6.65
Juab County	12-000	4.85% *	1.00%	0.25%			0.30%	0.25%													6.65
Eureka	12-009	4.85% *	1.00%	0.25%			0.30%	0.25%	0.30%												6.95
Levan	12-019	4.85% *	1.00%	0.25%			0.30%	0.25%													6.65
Mona	12-024	4.85% *	1.00%	0.25%			0.30%	0.25%	0.30%						0.10%						7.05
Nephi	12-026	4.85% *	1.00%	0.25%			0.30%	0.25%	0.30%						0.10%						7.05
Rocky Ridge Town	12-030	4.85% *	1.00%	0.25%			0.30%	0.25%													6.65
Santaquin South	12-050	4.85% *	1.00%	0.25%	0.25%		0.30%	0.25%							0.10%						7.00
MIDA NG - Juab Co	(a) 12-300	4.85% *	1.00%	0.25%			0.30%	0.25%													6.65
UIPA Agri-Park	(a) 12-500	4.85% *	1.00%	0.25%			0.30%	0.25%													6.65
Kane County	13-000	4.85% *	1.00%	0.25%							0.25%			1.00%							7.35
Alton	13-001	4.85% *	1.00%	0.25%							0.25%			1.00%							7.35
Glendale	13-002	4.85% *	1.00%	0.25%							0.25%			1.00%							7.35
Kanab	13-004	4.85% *	1.00%	0.25%							0.25%			1.00%	0.10%			1.00%			8.45
Orderville	13-007	4.85% *	1.00%	0.25%							0.25%			1.00%				1.00%			8.35
Big Water	13-010	4.85% *	1.00%	0.25%							0.25%			1.00%							7.35
Millard County	14-000	4.85% *	1.00%	0.25%							0.25%										6.35
Delta	14-000	4.85% *	1.00%	0.25%							0.25%										6.35
Fillmore	14-014	4.85% *	1.00%	0.25%					0.30%		0.25%				0.10%						6.75
Hinckley	14-023	4.85% *	1.00%	0.25%					0.0070		0.25%				0.1070						6.35
Holden	14-024	4.85% *	1.00%	0.25%							0.25%										6.35
Kanosh	14-026	4.85% *	1.00%	0.25%							0.25%										6.35
Leamington	14-028	4.85% *	1.00%	0.25%							0.25%										6.35
Lynndyl	14-030	4.85% *	1.00%	0.25%			1				0.25%									<u> </u>	6.35
Meadow	14-034	4.85% *	1.00%	0.25%							0.25%										6.35
Oak City	14-037	4.85% *	1.00%	0.25%							0.25%										6.35
Scipio	14-040	4.85% *	1.00%	0.25%					0.30%		0.25%										6.65
MIDA NG - Fillmore	(a) 14-301	4.85% *	1.00%	0.25%					0.30%		0.25%				0.10%						6.75
UIPA HC - Millard Co	(a) 14-500	4.85% *	1.00%	0.25%							0.25%										6.35
UIPA HC - Fillmore	(a) 14-501	4.85% *	1.00%	0.25%					0.30%		0.25%				0.10%			i l			6.75
Morgan County	15-000	4.85% *	1.00%	0.25%				0.25%			0.25%				0.10%						6.70
Morgan City	15-000	4.85% *	1.00%	0.25%				0.25%	0.25%		0.25%				0.10%					<u> </u>	6.95
,							I		0.2070		0.2070		1	1	0.1070					1	
Piute County	16-000	4.85% *	1.00%	0.25%			┥──┤	0.25%										┝───┤		──	6.35
	16-003	4.85% *	1.00%	0.25%			├	0.25%										┢────┤		──	6.35
Junction	16-005	4.85% *	1.00%	0.25%				0.25%										┝───┤		┝───	6.35
Kingston	16-006	4.85% *	1.00%	0.25%				0.25%					ļ	ļ				┢───┤		──	6.35
Marysvale	16-007	4.85% *	1.00%	0.25%				0.25%										L			6.3



UTAH CODE TITLE 59, CHAPTER 12 - SALES & USE TAX ACT COMBINED SALES AND USE TAX RATES Tax Rates Subject to Streamline Sales Tax Rules OTHER TAXES APPLY TO CERTAIN TRANSACTIONS

Rates In effect as of July 1, 2025

Please see instructions below

ST = State Sales & Use Tax LS = Local Sales & Use Tax CO = County Option Sales Tax

MF = Mass tran Fixed Guideway CT = County Option Transportation

MT = Mass Transit Tax MA = Add'l Mass Transit Tax

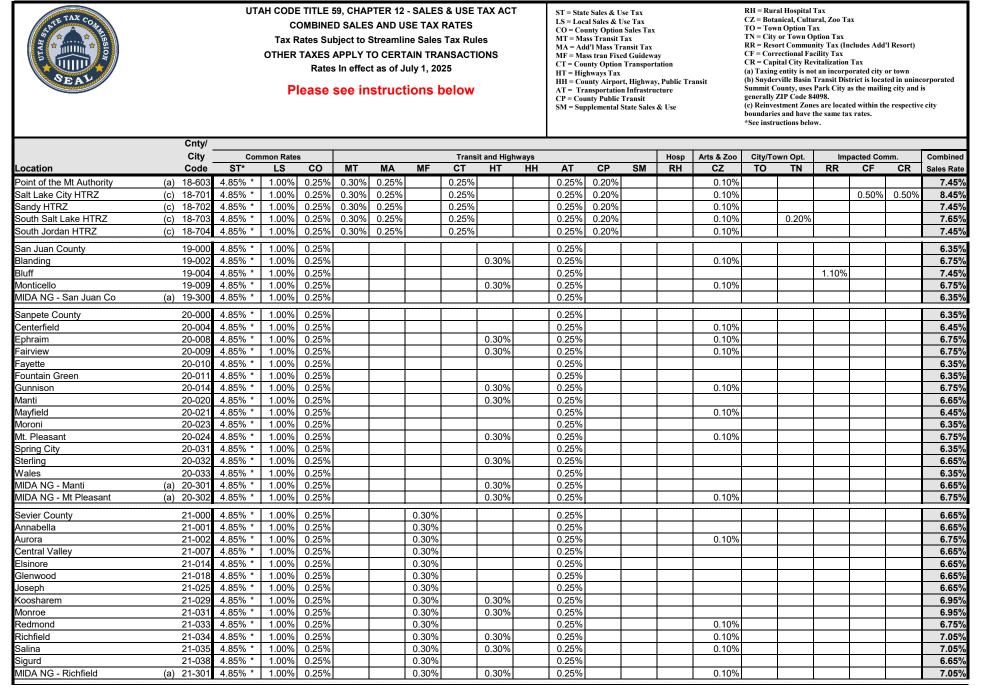
HT = Highways Tax

- RH = Rural Hospital Tax CZ = Botanical, Cultural, Zoo Tax TO = Town Option Tax

 - TN = City or Town Option Tax RR = Resort Community Tax (Includes Add'l Resort)
 - CF = Correctional Facility Tax CR = Capital City Revitalization Tax

 - (a) Taxing entity is not an incorporated city or town (b) Snyderville Basin Transit District is located in unincorporated
 - Summit County, uses Park City as the mailing city and is generally ZIP Code 84098. (c) Reinvestment Zones are located within the respective city
- HH = County Airport, Highway, Public Transit AT = Transportation Infrastructure **CP = County Public Transit**
- SM = Supplemental State Sales & Use
- boundaries and have the same tax rates. *See instructions below.

	Cnty/																				
	City	Com	nmon Rates	;				Trans	it and Hig	hways				Hosp	Arts & Zoo	City/To	wn Opt.	Im	pacted Co	mm.	Combined
Location	Code	ST*	LS	CO	МТ	MA	MF	СТ	HT	HH	AT	СР	SM	RH	CZ	то	TN	RR	CF	CR	Sales Rate
Rich County	17-000	4.85% *	1.00%	0.25%			0.30%				0.25%										6.65%
Garden City	17-001	4.85% *	1.00%	0.25%			0.30%				0.25%							1.60%			8.25%
Laketown	17-002	4.85% *	1.00%	0.25%			0.30%				0.25%										6.65%
Randolph	17-005	4.85% *	1.00%	0.25%			0.30%				0.25%										6.65%
Woodruff	17-010	4.85% *	1.00%	0.25%			0.30%				0.25%										6.65%
Salt Lake County	18-000	4.85% *	1.00%	0.25%	0.30%	0.25%		0.25%			0.25%	0.20%			0.10%						7.45%
Alta	18-003	4.85% *	1.00%	0.25%	0.30%	0.25%		0.25%			0.25%	0.20%			0.10%			1.60%			9.05%
Brighton	18-010	4.85% *	1.00%	0.25%	0.30%	0.25%		0.25%			0.25%	0.20%			0.10%			1.10%			8.55%
Bluffdale	18-019	4.85% *	1.00%	0.25%	0.30%	0.25%		0.25%			0.25%	0.20%			0.10%						7.45%
Cottonwood Heights	18-020	4.85% *	1.00%	0.25%	0.30%	0.25%		0.25%			0.25%	0.20%			0.10%						7.45%
Draper	18-039	4.85% *	1.00%	0.25%	0.30%	0.25%		0.25%			0.25%	0.20%			0.10%						7.45%
Herriman	18-060	4.85% *	1.00%	0.25%	0.30%	0.25%		0.25%			0.25%	0.20%			0.10%						7.45%
Holladay	18-065	4.85% *	1.00%	0.25%	0.30%	0.25%		0.25%			0.25%	0.20%			0.10%						7.45%
Midvale	18-093	4.85% *	1.00%	0.25%	0.30%	0.25%		0.25%			0.25%	0.20%			0.10%						7.45%
Millcreek	18-094	4.85% *	1.00%	0.25%	0.30%	0.25%		0.25%			0.25%	0.20%			0.10%						7.45%
Murray	18-096	4.85% *	1.00%	0.25%	0.30%	0.25%		0.25%			0.25%	0.20%			0.10%		0.20%				7.65%
Riverton	18-118	4.85% *	1.00%	0.25%	0.30%	0.25%		0.25%			0.25%	0.20%			0.10%						7.45%
Salt Lake City	18-122	4.85% *	1.00%	0.25%	0.30%	0.25%		0.25%			0.25%	0.20%			0.10%				0.50%	0.50%	8.45%
Sandy	18-131	4.85% *	1.00%	0.25%	0.30%	0.25%		0.25%			0.25%	0.20%			0.10%						7.45%
South Jordan	18-138	4.85% *	1.00%	0.25%	0.30%	0.25%		0.25%			0.25%	0.20%			0.10%						7.45%
South Salt Lake	18-139	4.85% *	1.00%	0.25%	0.30%	0.25%		0.25%			0.25%	0.20%			0.10%		0.20%				7.65%
Taylorsville	18-142	4.85% *	1.00%	0.25%	0.30%	0.25%		0.25%			0.25%	0.20%			0.10%						7.45%
West Jordan	18-155	4.85% *	1.00%	0.25%	0.30%	0.25%		0.25%			0.25%	0.20%			0.10%						7.45%
West Valley City	18-167	4.85% *	1.00%	0.25%	0.30%	0.25%		0.25%			0.25%	0.20%			0.10%						7.45%
Utah Data Center SL Co	(a) 18-300	4.85% *	1.00%	0.25%	0.30%	0.25%		0.25%			0.25%	0.20%			0.10%						7.45%
MIDA MVP - SLC	(a) 18-301	4.85% *	1.00%	0.25%	0.30%	0.25%		0.25%			0.25%	0.20%			0.10%			1.60%	0.50%	0.50%	10.05%
MIDA NG - SL Co	(a) 18-302	4.85% *	1.00%	0.25%	0.30%	0.25%		0.25%			0.25%	0.20%			0.10%						7.45%
MIDA NG - Herriman	(a) 18-303	4.85% *	1.00%	0.25%	0.30%	0.25%		0.25%			0.25%	0.20%			0.10%						7.45%
MIDA NG - Bluffdale	(a) 18-304	4.85% *	1.00%	0.25%	0.30%	0.25%		0.25%			0.25%	0.20%			0.10%						7.45%
MIDA NG - Draper	(a) 18-305	4.85% *	1.00%	0.25%	0.30%	0.25%		0.25%			0.25%	0.20%			0.10%						7.45%
Copperton Township	18-401	4.85% *	1.00%	0.25%	0.30%	0.25%		0.25%			0.25%	0.20%			0.10%						7.45%
Emigration Canyon Township	18-402	4.85% *	1.00%	0.25%	0.30%	0.25%		0.25%			0.25%	0.20%			0.10%						7.45%
Kearns Township	18-403	4.85% *	1.00%	0.25%	0.30%	0.25%		0.25%			0.25%	0.20%			0.10%						7.45%
Magna Township	18-404	4.85% *	1.00%	0.25%	0.30%	0.25%		0.25%			0.25%	0.20%			0.10%						7.45%
White City Township	18-405	4.85% *	1.00%	0.25%	0.30%	0.25%		0.25%			0.25%	0.20%			0.10%						7.45%
Inland Port Salt Lake City	(a) 18-501	4.85% *	1.00%	0.25%	0.30%	0.25%		0.25%			0.25%	0.20%			0.10%				0.50%	0.50%	8.45%
Inland Port West Valley City	(a) 18-502	4.85% *	1.00%	0.25%	0.30%	0.25%		0.25%			0.25%	0.20%			0.10%						7.45%
Inland Port Magna	(a) 18-503	4.85% *	1.00%	0.25%	0.30%	0.25%		0.25%			0.25%	0.20%			0.10%						7.45%
Inland Port Salt Lake County	(a) 18-504	4.85% *	1.00%	0.25%	0.30%	0.25%		0.25%			0.25%	0.20%			0.10%						7.45%
SLC Convention Hotel	(a) 18-601	4.85% *	1.00%	0.25%	0.30%	0.25%		0.25%			0.25%	0.20%			0.10%				0.50%	0.50%	8.45%
Fairpark Dist	(a) 18-602	4.85% *	1.00%	0.25%	0.30%	0.25%		0.25%			0.25%	0.20%			0.10%				0.50%	0.50%	8.45%





UTAH CODE TITLE 59, CHAPTER 12 - SALES & USE TAX ACT COMBINED SALES AND USE TAX RATES Tax Rates Subject to Streamline Sales Tax Rules OTHER TAXES APPLY TO CERTAIN TRANSACTIONS

Rates In effect as of July 1, 2025

Please see instructions below

LS = Local Sales & Use Tax CO = County Option Sales Tax MT = Mass Transit Tax MA = Add'l Mass Transit Tax

ST = State Sales & Use Tax

MF = Mass tran Fixed Guideway

CT = County Option Transportation HT = Highways Tax

HH = County Airport, Highway, Public Transit

- AT = Transportation Infrastructure CP = County Public Transit

RH = Rural Hospital Tax CZ = Botanical, Cultural, Zoo Tax TO = Town Option Tax TN = City or Town Option Tax RR = Resort Community Tax (Includes Add'l Resort) CF = Correctional Facility Tax CR = Capital City Revitalization Tax (a) Taxing entity is not an incorporated city or town (b) Snyderville Basin Transit District is located in unincorporated Summit County, uses Park City as the mailing city and is generally ZIP Code 84098.

												oplemental s		& Use		boundari	estment Zon es and have ructions belo	the same ta		ne respectiv	e city
	Cnty/																				
	City		nmon Rates						it and High					Hosp	Arts & Zoo		own Opt.		pacted Co		Combined
Location	Code	ST*	LS	CO	MT	MA	MF	СТ	HT	HH	AT	CP	SM	RH	CZ	то	TN	RR	CF	CR	Sales Rate
Summit County	22-000	4.85% *	1.00%	0.25%		0.25%		0.25%			0.25%	0.20%		0.50%	0.10%						7.65%
Coalville	22-006	4.85% *	1.00%	0.25%		0.25%		0.25%			0.25%	0.20%		0.50%	0.10%						7.65%
Francis	22-013	4.85% *	1.00%	0.25%		0.25%		0.25%			0.25%	0.20%		0.50%	0.10%						7.65%
Henefer	22-017	4.85% *	1.00%	0.25%		0.25%		0.25%			0.25%	0.20%		0.50%	0.10%						7.65%
Kamas	22-022	4.85% *	1.00%	0.25%		0.25%		0.25%			0.25%	0.20%		0.50%	0.10%						7.65%
Oakley	22-029	4.85% *	1.00%	0.25%		0.25%		0.25%			0.25%	0.20%		0.50%	0.10%					<u> </u>	7.65%
Park City	(b) 22-030	4.85% *	1.00%	0.25%	0.30%	0.25%		0.25%			0.25%	0.20%		0.50%	0.10%			1.60%		<u> </u>	9.55%
Snyderville Basin Tr Dist	(b) 22-900	4.85% *	1.00%	0.25%	0.30%	0.25%		0.25%			0.25%	0.20%		0.50%	0.10%				l		7.95%
Tooele County	23-000	4.85% *	1.00%	0.25%				0.25%			0.25%										6.60%
Erda	23-018	4.85% *	1.00%	0.25%	0.30%			0.25%			0.25%										6.90%
Erda City West	23-020	4.85% *	1.00%	0.25%				0.25%			0.25%										6.60%
Grantsville	23-023	4.85% *	1.00%	0.25%	0.30%			0.25%			0.25%				0.10%						7.00%
Lakepoint City	23-031	4.85% *	1.00%	0.25%	0.30%			0.25%			0.25%										6.90%
Lakepoint Transit	23-035	4.85% *	1.00%	0.25%	0.30%			0.25%			0.25%										6.90%
Stockton	23-046	4.85% *	1.00%	0.25%				0.25%			0.25%										6.60%
Tooele City	23-048	4.85% *	1.00%	0.25%	0.30%			0.25%			0.25%				0.10%						7.00%
Vernon	23-050	4.85% *	1.00%	0.25%				0.25%			0.25%										6.60%
Wendover	23-052	4.85% *	1.00%	0.25%				0.25%			0.25%										6.60%
Rush Valley	23-056	4.85% *	1.00%	0.25%				0.25%			0.25%										6.60%
Lincoln	(a) 23-065	4.85% *	1.00%	0.25%	0.30%			0.25%			0.25%										6.90%
Stansbury Park	(a) 23-066	4.85% *	1.00%	0.25%	0.30%			0.25%			0.25%										6.90%
Dugway Proving Grounds	(a) 23-301	4.85% *	1.00%	0.25%				0.25%			0.25%									<u> </u>	6.60%
MIDA NG - Tooele City	(a) 23-302	4.85% *	1.00%	0.25%	0.30%			0.25%			0.25%				0.10%					<u> </u>	7.00%
UIPA Tooele Valley	(a) 23-500	4.85% *	1.00%	0.25%				0.25%			0.25%									<u> </u>	6.60%
UIPA Twenty Wells	(a) 23-501	4.85% *	1.00%	0.25%	0.30%			0.25%			0.25%				0.10%						7.00%
Uintah County	24-000	4.85% *	1.00%	0.25%							0.25%				0.10%						6.45%
Naples	24-014	4.85% *	1.00%	0.25%					0.30%		0.25%				0.10%		0.20%				6.95%
Vernal	24-024	4.85% *	1.00%	0.25%					0.30%		0.25%				0.10%		0.20%				6.95%
Ballard	24-028	4.85% *	1.00%	0.25%							0.25%				0.10%					<u> </u>	6.45%
Utah County	25-000	4.85% *	1.00%	0.25%	0.25%		0.30%			0.25%	0.25%	0.20%									7.35%
Alpine	25-001	4.85% *	1.00%	0.25%	0.25%		0.30%			0.25%	0.25%	0.20%			0.10%						7.45%
American Fork	25-002	4.85% *	1.00%	0.25%	0.25%		0.30%			0.25%	0.25%	0.20%			0.10%						7.45%
Bluffdale South	25-010	4.85% *	1.00%	0.25%	0.25%		0.30%			0.25%	0.25%	0.20%									7.35%
Cedar Fort	25-019	4.85% *	1.00%	0.25%	0.25%		0.30%			0.25%	0.25%	0.20%									7.35%
Draper City South	25-029	4.85% *	1.00%	0.25%	0.25%		0.30%			0.25%	0.25%	0.20%									7.35%
Eagle Mountain	25-030	4.85% *	1.00%	0.25%	0.25%		0.30%			0.25%	0.25%	0.20%									7.35%
Fairfield	25-035	4.85% *	1.00%	0.25%	0.25%		0.30%			0.25%	0.25%	0.20%									7.35%
Genola	25-038	4.85% *	1.00%	0.25%	0.25%		0.30%			0.25%	0.25%	0.20%									7.35%
Goshen	25-043	4.85% *	1.00%	0.25%	0.25%		0.30%			0.25%	0.25%	0.20%									7.35%

25-066

4.85% *

1.00%

0.25%

0.25%

Lehi

0.25%

0.25%

0.20%

0.30%

7.45%

0.10%



UTAH CODE TITLE 59, CHAPTER 12 - SALES & USE TAX ACT COMBINED SALES AND USE TAX RATES Tax Rates Subject to Streamline Sales Tax Rules OTHER TAXES APPLY TO CERTAIN TRANSACTIONS

Rates In effect as of July 1, 2025

Please see instructions below

ST = State Sales & Use Tax LS = Local Sales & Use Tax CO = County Option Sales Tax

MF = Mass tran Fixed Guideway CT = County Option Transportation

AT = Transportation Infrastructure

MT = Mass Transit Tax MA = Add'l Mass Transit Tax

HT = Highways Tax

- RH = Rural Hospital Tax CZ = Botanical, Cultural, Zoo Tax TO = Town Option Tax

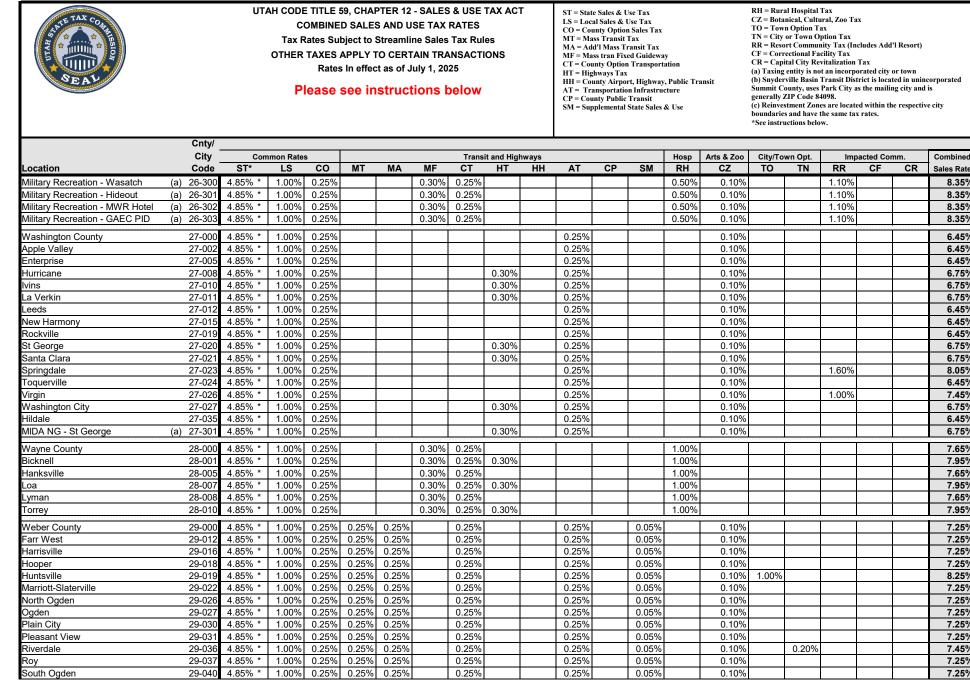
 - TN = City or Town Option Tax RR = Resort Community Tax (Includes Add'l Resort)
 - CF = Correctional Facility Tax CR = Capital City Revitalization Tax

 - (a) Taxing entity is not an incorporated city or town
 - (b) Snyderville Basin Transit District is located in unincorporated Summit County, uses Park City as the mailing city and is
 - generally ZIP Code 84098. (c) Reinvestment Zones are located within the respective city
- **CP = County Public Transit** SM = Supplemental State Sales & Use

HH = County Airport, Highway, Public Transit

- boundaries and have the same tax rates.
- *See instructions below.

	Cnty/																				
	City		nmon Rates	-					it and High	-				Hosp	Arts & Zoo	City/To			pacted Cor		Combined
Location	Code	ST*	LS	CO	MT	MA	MF	СТ	HT	HH	AT	CP	SM	RH	CZ	то	TN	RR	CF	CR	Sales Rate
Lindon	25-070	4.85% *	1.00%	0.25%	0.25%		0.30%			0.25%	0.25%	0.20%			0.10%						7.45%
Mapleton	25-073	4.85% *	1.00%	0.25%	0.25%		0.30%			0.25%	0.25%	0.20%			0.10%						7.45%
Orem	25-083	4.85% *	1.00%	0.25%	0.25%		0.30%			0.25%	0.25%	0.20%			0.10%						7.45%
Payson	25-085	4.85% *	1.00%	0.25%	0.25%		0.30%			0.25%	0.25%	0.20%			0.10%						7.45%
Pleasant Grove	25-088	4.85% *	1.00%	0.25%	0.25%		0.30%			0.25%	0.25%	0.20%			0.10%						7.45%
Provo	25-090	4.85% *	1.00%	0.25%	0.25%		0.30%			0.25%	0.25%	0.20%			0.10%						7.45%
Salem	25-096	4.85% *	1.00%	0.25%	0.25%		0.30%			0.25%	0.25%	0.20%									7.35%
Santaquin	25-097	4.85% *	1.00%	0.25%	0.25%		0.30%			0.25%	0.25%	0.20%			0.10%						7.45%
Saratoga Springs	25-098	4.85% *	1.00%	0.25%	0.25%		0.30%			0.25%	0.25%	0.20%			0.10%						7.45%
Highland	25-099	4.85% *	1.00%	0.25%	0.25%		0.30%			0.25%	0.25%	0.20%			0.10%						7.45%
Spanish Fork	25-103	4.85% *	1.00%	0.25%	0.25%		0.30%			0.25%	0.25%	0.20%			0.10%						7.45%
Springville	25-106	4.85% *	1.00%	0.25%	0.25%		0.30%			0.25%	0.25%	0.20%			0.10%						7.45%
Vineyard	25-117	4.85% *	1.00%	0.25%	0.25%		0.30%			0.25%	0.25%	0.20%			0.10%						7.45%
Cedar Hills	25-123	4.85% *	1.00%	0.25%	0.25%		0.30%			0.25%	0.25%	0.20%			0.10%						7.45%
Elk Ridge	25-124	4.85% *	1.00%	0.25%	0.25%		0.30%			0.25%	0.25%	0.20%									7.35%
Woodland Hills	25-125	4.85% *	1.00%	0.25%	0.25%		0.30%			0.25%	0.25%	0.20%									7.35%
Utah Data Center Utah Co	(a) 25-300	4.85% *	1.00%	0.25%	0.25%		0.30%			0.25%	0.25%	0.20%									7.35%
MIDA MVP - Ut Co	(a) 25-301	4.85% *	1.00%	0.25%	0.25%		0.30%			0.25%	0.25%	0.20%						1.60%			8.95%
MIDA NG - Utah Co	(a) 25-302	4.85% *	1.00%	0.25%	0.25%		0.30%			0.25%	0.25%	0.20%									7.35%
MIDA NG - Bluffdale S	(a) 25-303	4.85% *	1.00%	0.25%	0.25%		0.30%			0.25%	0.25%	0.20%									7.35%
MIDA NG - Eagle Mt	(a) 25-304	4.85% *	1.00%	0.25%	0.25%		0.30%			0.25%	0.25%	0.20%									7.35%
MIDA NG - Lehi	(a) 25-305	4.85% *	1.00%	0.25%	0.25%		0.30%			0.25%	0.25%	0.20%			0.10%						7.45%
MIDA NG - American Fork	(a) 25-306	4.85% *	1.00%	0.25%	0.25%		0.30%			0.25%	0.25%	0.20%			0.10%						7.45%
MIDA NG - Spanish Fork	(a) 25-307	4.85% *	1.00%	0.25%	0.25%		0.30%			0.25%	0.25%	0.20%			0.10%						7.45%
Vineyard HTRZ	(c) 25-702	4.85% *	1.00%	0.25%	0.25%		0.30%			0.25%	0.25%	0.20%			0.10%						7.45%
ULA Utah County	(a) 25-800	4.85% *	1.00%	0.25%	0.25%		0.30%			0.25%	0.25%	0.20%									7.35%
ULA Genola	(a) 25-801	4.85% *	1.00%	0.25%	0.25%		0.30%			0.25%	0.25%	0.20%									7.35%
ULA Lehi	(a) 25-802	4.85% *	1.00%	0.25%	0.25%		0.30%			0.25%	0.25%	0.20%			0.10%						7.45%
ULA Lindon	(a) 25-803	4.85% *	1.00%	0.25%	0.25%		0.30%			0.25%	0.25%	0.20%			0.10%						7.45%
ULA Provo	(a) 25-804	4.85% *	1.00%	0.25%	0.25%		0.30%			0.25%	0.25%	0.20%			0.10%						7.45%
ULA Vineyard	(a) 25-805	4.85% *	1.00%	0.25%	0.25%		0.30%			0.25%	0.25%	0.20%			0.10%						7.45%
Wasatch County	26-000	4.85% *	1.00%	0.25%			0.30%	0.25%						0.50%	0.10%						7.25%
Charleston	26-003	4.85% *	1.00%	0.25%			0.30%	0.25%						0.50%	0.10%						7.25%
Daniel	26-005	4.85% *	1.00%	0.25%			0.30%	0.25%						0.50%	0.10%						7.25%
Heber	26-008	4.85% *	1.00%	0.25%			0.30%	0.25%	0.30%					0.50%	0.10%						7.55%
Independence	26-009	4.85% *	1.00%	0.25%			0.30%	0.25%						0.50%	0.10%			1.10%			8.35%
Interlaken	26-010	4.85% *	1.00%	0.25%			0.30%	0.25%						0.50%	0.10%						7.25%
Midway	26-011	4.85% *	1.00%	0.25%			0.30%	0.25%	0.30%					0.50%	0.10%			1.10%			8.65%
Park City East	26-013	4.85% *	1.00%	0.25%	0.30%		0.30%	0.25%						0.50%	0.10%			1.60%			9.15%
Wallsburg	26-014	4.85% *	1.00%	0.25%			0.30%	0.25%						0.50%	0.10%						7.25%
Hideout	26-020	4.85% *	1.00%	0.25%			0.30%	0.25%						0.50%	0.10%						7.25%



8.35%

8.35%

8.35%

8.35%

6.45%

6.45%

6.45%

6.75%

6.75%

6.75%

6.45%

6.45%

6.45%

6.75%

6.75%

8.05%

6.45%

7.45%

6.75%

6.45%

6.75%

7.65%

7.95%

7.65%

7.95%

7.65%

7.95%

7.25%

7.25%

7.25%

7.25%

8.25%

7.25%

7.25%

7.25%

7.25%

7.25%

7.45%

7.25%

7.25%

TAX CORPUSION		COMBINE Tax Rates Su OTHER TAXES Rate:	59, CHAPTER 12 - SALES & USE TAX ACT 2D SALES AND USE TAX RATES bject to Streamline Sales Tax Rules APPLY TO CERTAIN TRANSACTIONS s In effect as of July 1, 2025 See instructions below	ST = State Sales & Use Tax LS = Local Sales & Use Tax CO = County Option Sales Tax MT = Mass Transit Tax MA = Add'l Mass Transit Tax MF = Mass tran Fixed Guidew: CT = County Option Transpor HT = Highways Tax HH = County Airport, Highwa; AT = Transportation Infrastru CP = County Public Transit SM = Supplemental State Sales	iy ation 7, Public Tr cture	ansit	CF = Correctional Fa CR = Capital City Re (a) Taxing entity is no (b) Snyderville Basin Summit County, uses generally ZIP Code &	Iral, Zoo Tax ax ption Tax nity Tax (Includes Add'l Resort) cility Tax it an incorporated city or town Transit District is located in unint Park City as the mailing city and 4098. es are located within the respectiv the same tax rates.	is
	Cnty/				-	•			
	City	Common Rates	Transit and Highways		Hosp	Arts & Zoo	City/Town Opt.	Impacted Comm.	Combined

	,																				
	City	Con	nmon Rate	s				Transi	t and Hig	hways				Hosp	Arts & Zoo	City/To	wn Opt.	Imp	pacted Cor	mm.	Combined
Location	Code	ST*	LS	СО	MT	MA	MF	СТ	HT	HH	AT	СР	SM	RH	CZ	то	TN	RR	CF	CR	Sales Rate
Uintah	29-043	4.85% *	1.00%	0.25%	0.25%	0.25%		0.25%			0.25%		0.05%		0.10%						7.25%
Washington Terrace	29-049	4.85% *	1.00%	0.25%	0.25%	0.25%		0.25%			0.25%		0.05%		0.10%						7.25%
West Haven	29-051	4.85% *	1.00%	0.25%	0.25%	0.25%		0.25%			0.25%		0.05%		0.10%						7.25%
Falcon Hill Riverdale	(a) 29-300	4.85% *	1.00%	0.25%	0.25%	0.25%		0.25%			0.25%		0.05%		0.10%		0.20%				7.45%
Falcon Hill Roy	(a) 29-301	4.85% *	1.00%	0.25%	0.25%	0.25%		0.25%			0.25%		0.05%		0.10%						7.25%
MIDA NG - South Ogden	(a) 29-302	4.85% *	1.00%	0.25%	0.25%	0.25%		0.25%			0.25%		0.05%		0.10%						7.25%
UIPA WW - Weber Co	(a) 29-500	4.85% *	1.00%	0.25%	0.25%	0.25%		0.25%			0.25%		0.05%		0.10%						7.25%

<u>COMMENTS:</u> <u>Changes to combined sales and use tax rates with an effective date of 07/01/2025</u>

	<u>County</u>	
	City	Tax
Location	Code Rate	Туре
Rich County	17-ALL 0.30% †	Fixed Guideway
Wayne County	28-ALL 0.30% †	Fixed Guideway
Salt Lake County	18-ALL 0.20% †	Public Transit
Summit County	22-ALL 0.50% †	Rural Hospital
Wayne County	28-ALL 1.00% †	Rural Hospital
UIPA CC - Wellington	04-501	Inland Port new project area
UIPA CC - Emery Co	08-500	Inland Port new project area
UIPA Verk - Spanish Fork	25-501	Ceased location